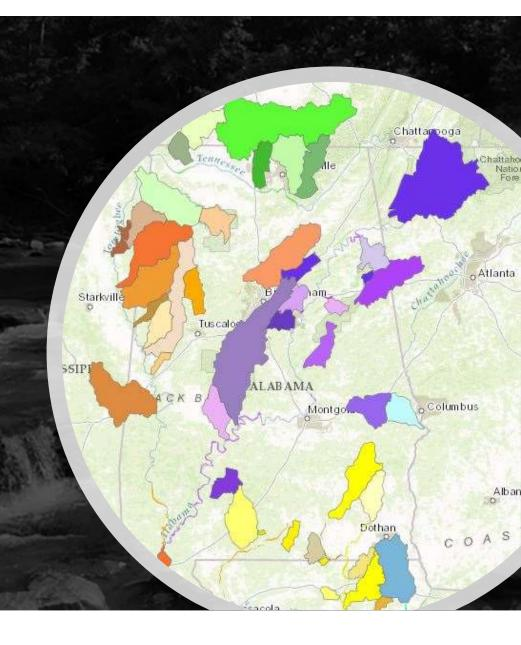


Priority Watersheds

- Based upon Biodiversity
- Strategic Habitat Units
- Federal, State, and Private Stakeholder Input



Paint Rock River – 20 Years of Conservation and Protection





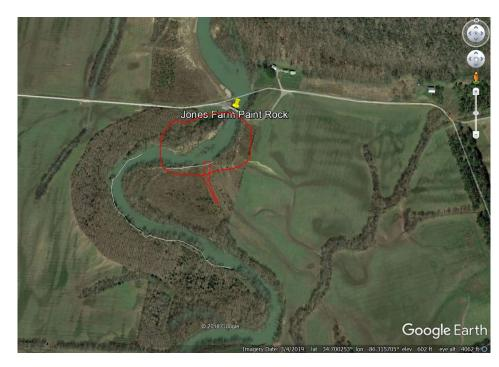
Jones Farm Phase 2

- Funding Secured (TVA)
- Survey and Design Complete
- Permits Pending
- 500 Linear Feet
- Top Priority with BEHI
- Plan to Begin Construction Summer 2020

Hellums Farm

- Funding Secured (NFWF)
- Survey and Design Completed Winter 2019
- 500 Linear Feet
- Top Priority with BEHI
- Plan to Begin Construction Summer 2020






Jones Farm Phase 2





Hellums Farm





Cahaba River

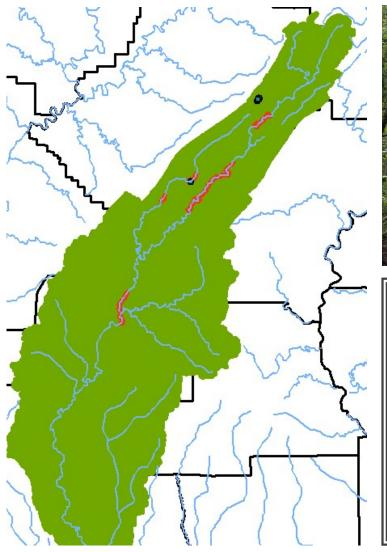
BEHI Analysis and Landowner Outreach

- 50%Completed
- Training Partners
- Landowner Identification and Outreach

Collaboration

- Hoover East Restoration
- AL River / Cahaba Fish Passage
- Shades Creek
 Watershed
 Management
 Plan







Cahaba BEHI and Urban Surveys







Locust Fork of the Black Warrior River

Fountain Farm Restoration

- Funding Secured and Pending (NRCS and NFWF)
- Survey and Design Complete
- Permits Pending
- 1200 Linear Feet
- Plan to Begin Construction Summer 2020

Regional Conservation Partnership Project

- Funding Pending
- \$1 Million (NRCS)
- \$1 Million Match
 - GSA
 - ADEM
 - USFWS
 - ADCNR
- Restoration and Monitoring

Fountain Farm Restoration










Fountain Farm Restoration









Big Canoe Creek

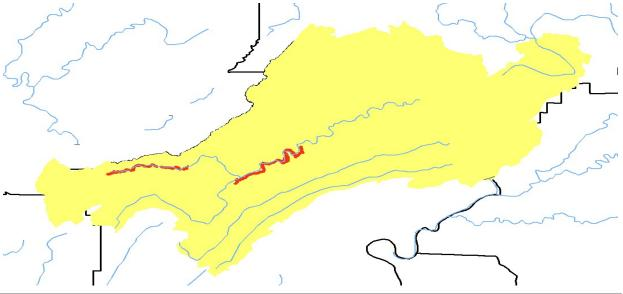
BEHI Analysis and Landowner Outreach

- 50% Completed
- Training Partners
- Landowner Identification and Outreach
- Friends of Big
 Canoe Creek

Collaboration

- Temperature Loggers (ADCNR and USFWS)
- GSA Surveys
- StreamStabilization
- Coosa Riverkeeper
- RCPP






BEHI and Landowner Outreach





Collaboration and Landowner Outreach



Questions???